Join us today!

You can help support our vital work managing Handa Island.

- Free entry to all our visitor centres and reserves
- Subscription to our *Scottish Wildlife* magazine
- Free copy of our *Exploring Reserves* guide
- Invitation to exclusive talks and events

Visit **scottishwildlifetrust.org.uk** for more information or call **0131 312 7765**

You might also like to visit ...



Loch of the Lowes Visitor Centre

Each spring, ospreys arrive here from west Africa. The observation hide offers stunning views of the ospreys rearing their chicks. Interactive displays in the centre tell the story of Lowes and its wildlife – otters, red squirrels and much more.

A Dunkeld PH8 0HH T 01350 727 337 E lochofthelowes@scottishwildlifetrust.org.uk



Ben Mor Coigach Wildlife Reserve

Ben Mor Coigach dominates the landscape north of Ullapool. Our largest reserve covers 6,000 hectares and is managed as a crofted estate. Coigach is a wild place; from its summit, spectacular views of the north west coast are laid out before you.

A Highlands IV26 2YJ T0131 312 7765

E enquiries@scottishwildlifetrust.org.uk



Rahoy Hills Wildlife Reserve

The Rahoy Hills encompass a diverse range of habitats from windswept grasslands, mires and heaths to cliffs, lochans and oak woodlands. The cliffs support tall-herb and arctic-alpine plants. If you are lucky, you will be able to see golden and sea eagles.

A Highlands PA34 SXE T 0131 312 7765
Eenquiries@scottishwildlifetrust.org.uk

For information on places to see near you, visit our website:

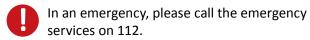
scottishwildlifetrust.org.uk/visit

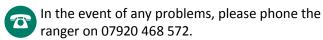
Please help Handa Island by making a donation today. Text "HANDA5" to 70085 to donate £5.

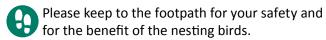
Texts are charged at your standard network rate.

Health & safety

Please read the following information carefully before setting out.









The boardwalk and grass path can become slippery when wet. Take care!



Stay away from the edge due to crumbling cliffs, slippery grass and high winds.



Ferry runs Apr to Aug, 9.30am-4.45pm. Last ferry to Handa 2pm. No service on Sundays.



Wilfully or recklessly disturbing wildlife is a criminal offence and we will report all incidents to the police.

Wildlife sightings

Please report all wildlife sightings on your return to the visitor shelter. You can also send pictures and sightings to the ranger by emailing handaranger@scottishwildlifetrust.org.uk



scott is hwild life trust.org. uk

Harbourside House 110 Commercial Street Edinburgh EH6 6NF T 0131 312 7765 E enquiries@scottishwildlifetrust.org.uk

The Scottish Wildlife Trust is a company limited by guarantee, registered in Scotland (no. SCO40247). It is also a Scottish registered charity (no SC005792). Cover image of puffin © Steve Gardner. Bo grey © Steve Gardner. Ben Mor Coigach © Mark Hamblin-2020/ISION. Rahoy © Scottish Wildlife Trust. Leaflet is printed on FSC accredited stock.

Sutherland's spectacular seabirds!





Handa Island

Wildlife Reserve

Handa Island

Wildlife Reserve

Visitor information

PUFFINS are best seen around the Great Stack from May to July.

GUILLEMOTS, FULMARS, RAZORBILLS AND KITTIWAKES reside here in their thousands, making the cliffs of Handa one of the most important colonies in the UK and Europe.

DOLPHINS, WHALES AND BASKING SHARKSare often seen off
the coast.

TORRIDONIAN SANDSTONE

is the bedrock of the island. Over 1,000 million years old, it provides good ledges for nesting birds. For more information, search online for North West Highlands Geopark.

HANDA is owned by the Scourie Estate and managed in partnership with the Scottish Wildlife Trust.

Welcome to Handa Island

Please stay on the path or **Great Stack** boardwalk at all times and do not approach any of the lochs. This is You are now in the historic village, last for your own safety and to avoid inhabited in 1847. Following the potato disturbing breeding birds and other famine all of the remaining 64 residents were wildlife. As you approach the moved across the Atlantic to Nova Scotia. northern cliffs take great care. See overleaf for more detailed health and safety information. Keep an eye out for the inquisitive red

Reep an eye out for the inquisitive red grouse, bullying bonxies (great skuas) and thieving Arctic skuas that nest here. Please keep to the path and, if the skuas swoop towards you, hold up your hand and move on quickly to keep disturbance to a minimum. Look out for flowers such as heathspotted orchids and lousewort in the heath.

At Puffin Bay, see the fulmars enjoying the wind and seals swimming in the water. Looking to the east, there are lots of great skuas that gather to bathe and drink on Swaabie Loch. Please do not approach the loch.

The Great Stack is a huge tower of Torridonian sandstone set apart from the main island. It holds an incredible density of seabirds. The Stack is nearly impossible to climb from the bottom. More people have stood on the moon than have reached the top of it!

Boulder Ba

Poll Ghlup is the name of this spectacular collapsed sea cave. Please stay away from the edge as there is an overhang all the way around. Moving on, keep an eye out to sea, where whales, dolphins and porpoises are often seen. Please allow at least 90 minutes of quick walking to return to the landing beach from this point.

Visitor shelter

Traigh Shourie

Map derived from OS data:

Ordnance Survey Licence No: 100028223

Dropping down to

Boulder Bay, you

can often see eider ducks

and ovstercatchers. Seals

sticking their noses out of the

water while they rest. This is

the best place on the island

to see an otter, so sit quietly

for a while and look carefully.

regularly "bottle" here,

